

All brand and product names are registered trademarks, trademarks or service marks of their respective holders.

SPECIFICATIONS SUBJECT TO CHANGE WITHOUT NOTICE PLEASE READ MANUAL BEFORE USING THE UNIT

FURUNO ELECTRIC CO., LTD. FURUNO ESPAÑA S.A. FURUNO FINLAND OY Nishinomiya, Hyogo, Japan www.furuno.com FURUNO U.S.A. INC. Camas, Washington, U.S.A. www.furunousa.com

**FURUNO (UK) LIMITED** Havant, Hampshire, U.K. www.furuno.co.uk

Ålesund, Norway www.furuno.no **FURUNO FRANCE S.A.S.** Bordeaux-Mérignac, France www.furuno.fr Västra Frölunda, Sweden

Madrid, Spain www.furuno.es FURUNO DANMARK A/S FURUNO POLSKA Sp. z o.o. Hvidovre, Denmark www.furuno.dk **FURUNO NORGE A/S** 

www.furuno.pl **FURUNO EURUS LLC** St. Petersburg, Russian Federation www.furuno.com.ru **FURUNO SVERIGE AB FURUNO DEUTSCHLAND GmbH** Rellingen, Germany

www.furuno.fi

**FURUNO HELLAS S.A.** Piraeus, Greece www.furuno.gr FURUNO (CYPRUS) LTD

RICO (PTE) LTD www.rico.com.sq



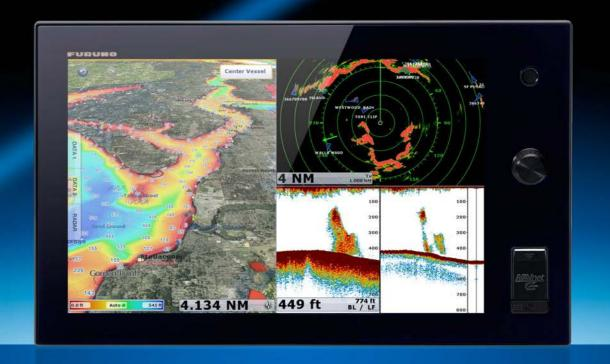
13025SK Printed in Japan

Catalogue No. R-201c

# FURUNO

Total Control at your Fingertips









Multi Touch Control · Wireless · TimeZero™ · Digital Revolution

















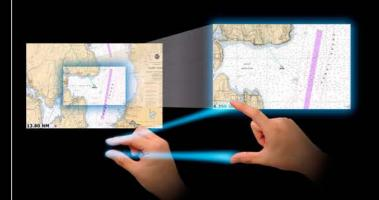







# Pinch-To-Zoom

TZtouch brings you pinch-to-zoom capability, as well as other multi touch gestures for the most intuitive navigation experience.





See Page 7-8 for details >>>

# Tablet & Smartphone Apps

Custom apps allow you to wirelessly view and control TZtouch from any iPhone, iPad, or iPod Touch\*.



# Wireless Hotspot Connectivity

TZtouch has wireless connectivity to hotspots, enabling the ability to download useful updates, such as real-time weather data, via the Internet.



See Page 10 for details >>>

# TZtouch Delivers A Huge Step Forward In Touch Screen Technology

Today's NavNet has come a long way from the first multi function display. Take one look and you will see just how far. A generous 9" or 14.1" display with edge-to-edge glass makes for a clean and stylish installation. The LED backlighting pushes light through every pixel on the screen for remarkable brightness. Anti-reflective glass coating is visible under any lighting condition. Configure the displays with a wide variety of sensors to build a navigation suite that meets your individual requirements.

With the NavNet TZtouch TZTBB, the display unit is selectable from virtually any size of wide or non-wide monitor supporting multi touch controls.

# **Bonded LCD - Clear Readability**

Our bonded LCDs offer a fog-free structural design that has been applied to both the TZT9 and TZT14. This ensures the display will never be affected by water condensation, caused by an air gap between the LCD and the front cover plate.



# Polarized Friendly - Clearly Remarkable

NavNet TZtouch TZT9 and TZT14 have an LCD screen that does not "black out" when wearing polarized sunglasses, providing clear visibility from virtually any angle.

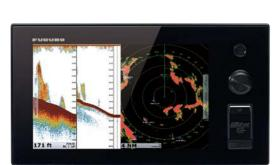








Brightness:



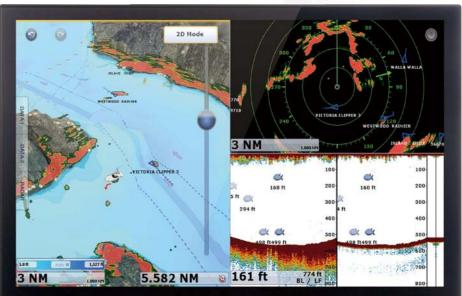






900 cd/m<sup>2</sup> (typical)







3 NM	Photo: Multi-touch marine display* with TZTBB processor (model MPU-002) * Local supply			
	Multi Function Display Black Box			
	Supports both wide and non-wide resolutions:			

Supports both wide and non-wide resolution: 1280 x 720 (16:9), 1280 x 800 (16:10), 1280 x 960 (4:3), 1280 x 1024 (5:4)

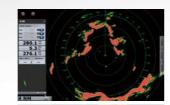


# «« Ethernet



# CAN bus >>>









# INSTRUMENTS










# FISH FINDER













# NavNet TZtouch Net work: Building Block Solution

NavNet TZtouch is built on an Ethernet network, allowing you to add as few or as many components as you desire, along with up to six displays, as well as CAN bus and NMEA2000 devices, to create your perfect navigation suite.

The NavNet TZtouch system is built upon the most advanced chart plotter technology. Add to this a UHD™ Radar and an FDF™ Fish Finder, along with your choice from a wide variety of sensor options. It is easy to see how a NavNet TZtouch chart plotter display is the genesis to begin building the most sophisticated navigation suite available.

# AUTOPILOT









#### NMEA0183 to CAN bus converter available

The optional IF-NMEA2K2 converts NMEA0183 sentences to FURUNO CAN bus PGNs, enabling conventional NMEA0183 navigation devices to be incorporated into the NavNet TZtouch network.



# COMPASS



Satellite Compass SC-30



Integrated Heading Sensor PG-700

# WEATHER FAX



**Network Weather** Facsimile Receiver FAX-30



PC

MAXSEA TimeZero Explorer PC Software



CAMERA





Network Satellite Weather and Radio Receiver RRWX2

Sirius weather coverage is currently available only in U.S. and Canada. Sirius subscription required.



Marine Entrtainment System

MS700 Series

# Depth/Speed/Temp Sensor Airmar DST-800

SENSORS

# REMOTE DISPLAY



RD-33

# Touch... and Go Menu Selection Be more hands-on with our easy-to-understand touch screen interface. You'll have full control of each component connected to the network right at your fingertips.

# RotoKey™ NavNet's revolutionary RotoKey™ now merges the power and versatility of touch screen control with an easy-to-use rotary knob. One turn of the RotoKey™ gives you instant access to full control of NavNet TZtouch. For the Blackbox model, the RotoKey™ menu will appear with one tap on the display. RotoKey™ menu on TZTBB

# The World's Most Advanced Multi Touch Navigation Interface

With Navnet TZtouch's high-sensitivity, touch screen interface, total control is at your fingertips. Navigation is simplified by using your fingers to zoom and pan around the chart. As soon as your fingers touch the display, taps, pinches and swipes are instantly transformed into action. You will learn your controls so quickly that you'll be up and running in no time. To make operation even easier while underway, adjustments such as range and gain are easily made from either the on-screen touch menu or our patented RotoKey<sup>TM</sup>.

#### **Multi Touch Control**

Furuno elevates marine touch screen technology to an entirely new level with the industry's first multi touch MFD. The use of multi touch technology opens the door to a wide variety of gesture-based commands.



#### Home Key

By simply pressing the Home key, you'll gain immediate access to your carousel of customized display configurations. The Home screen is where you can find, select, and custom build the presentation modes you want to display. For TZTBB, Home icon is displayed on the screen.



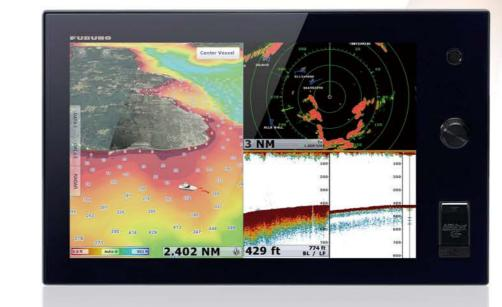
**Dual SD Card Slot** 

# Get Connected With Our Wireless Interface

Engineered to utilize the latest technology, NavNet TZtouch opens the door to cutting edge wireless LAN features, such as tablet and smartphone apps, real time weather data, software updates and more.

Visit the Apple App Store to download these FREE apps to view and control NavNet TZtouch.

# Remotely View And Control TZtouch With Apps Designed For Your Smartphone And Tablet



# NavNet Viewer App


Conveniently view information shared wirelessly by the NavNet TZtouch network on your Apple mobile products\*. As one of the features, you can flick through instrument pages to view key navigational information, such as Depth, Temp, Wind, COG, Fish Finder display and much more.

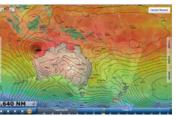
\*Other mobile platforms to be supported in the future

# Marina Weather Fareast

The weather tool is completely free and easy to use, giving you unlimited access to weather forecasts worldwide 24 hours a day provided by NavCenter. Select geographic coverage,

data type, period of time, and then choose how to receive the file. NavNet TZtouch provides up to 16 days of weather forecasting.







Take full control of your NavNet in a whole new way. The TZtouch Remote app allows you to operate your system remotely with an iPad over wireless LAN, when connected to the network.

2.402 NM 429 ft





0.0 Serie 10min 15min M

34°06.326' S

135°06.826'W



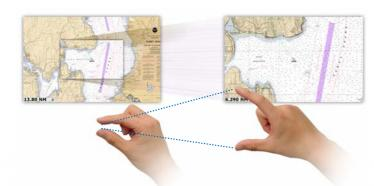
# Nothing Is faster Than TimeZero™



NavNet TZtouch's TimeZero<sup>™</sup> technology delivers chart processing like you've never seen before – seamless chart handling, zooming and panning without the screen disappearing. TimeZero<sup>™</sup> technology redefines the meaning of stress-free operation by smoothing out your chart handling actions.

# The Only Acceptable Wait Time is Zero: TimeZero™ Technology Changes Your Perspective on Chart Redraw

Equipped with powerful TimeZero™ technology, NavNet TZtouch will completely transform the way you navigate. You can scroll, pan, zoom in/out with a smooth, fast and seamless graphics engine. Navigating in a fully 3D environment offers you a true perspective and wider area of view around the ship, which allows you to better plan your routes, while TimeZero™ technology updates the information on your screen with virtually no redraw.





# Chart Plotter

NavNet TZtouch is the only chart plotter on the market that provides users the ability to choose from official NOAA raster and vector charts, or optional "C-Map by Jeppesen" and "Datacore by Navionics" vector cartography, etc. Fully integrating a cutting-edge data algorithm with a high-resolution image processing technique, MapMedia delivers digital navigation charts and satellite photography with absolute clarity. MapMedia vector and raster charts are built upon 3D architecture, which is smoothly integrated with NavNet's TimeZero™ technology.







2D Vector

3D Raster with Satellite Photo

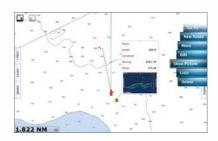
#### Satellite PhotoFusion™

You can load any two ultra-wide high-resolution satellite photo areas at your convenience. Land areas (zero depth) are completely opaque, so these areas are displayed as high-resolution satellite photos on the chart. As the depth increases, the satellite photography becomes more transparent. This allows you to see where the shallows end and the deeper water begins, while still allowing the raster or vector chart to be visible.



#### **Screen Capture With Event**

When an event is entered on the plotter display, a screen capture image can be saved with the point. Tapping the saved point, a screenshot appears in a pop-up window. Any screenshots (ex. Fish Finder, Radar) can be included to customize with your own plotter information.



#### **Fuel Max Range**

When a route is activated, NavNet TZtouch will display a pump icon at the spot on the route, where it is predicted that the fuel supply will be exhausted.



80 %	70 %
STANBOARD TANK	PORTIONS
3,038	11h30'
3,030	
264	227.8

The tank level display also available on the instrument page.



#### NavNet TZtouch Radar Sensor Options

Sensor Lineup						
ciisoi Liiicup	DRS2D	DRS4D	DRS4A	DRS6A	DRS12A	DRS25A
Output Power	2.2 kW	4 kW	4 kW	6 kW	12 kW	25 kW
Size	19 inch	24 inch	3.5 ft	4 ft	4 ft/6 ft	4 ft/6 ft
Antenna Type	Radome	Radome	Open	Open	Open	Open
Horizontal	5.2°	3.9°	2.3°	1.9°	1.9°/1.4°	1.9°/1.4°
Beam Width Vertical	25°	25°	22°	22°	22°/22°	22°/22°
Max. Range	24 nm	36 nm	48 nm	64 nm	72 nm	96 nm
48 rpm Capability	<b>✓</b>	<b>✓</b>	<b>✓</b>	<b>✓</b>	<b>✓</b>	<b>✓</b>
Req'd Power Amp Unit	PSU-012/PSU-017*	PSU-012/PSU-017*	PSU-012	PSU-012	PSU-012	PSU-013

\*Available in Spring 2013

The radar antenna complies with IEC62252 Ed.1:2004 (Clauses 4.33, 5.33, Annex D) relevant to radio characteristic.

# Ultra High Definition (UHD™) Digital Radar

FURUNO has taken its NMEA award-winning radar technology to the next level with Ultra High Definition Digital Radar. UHD™ offers crystal clear target presentation with automatic, real-time digital signal processing. Antenna rotation speed (24/36/48 rpm) is automatically shifted to the appropriate pulse length. Commercial-grade radar performance is now available in the ultimate MFD navigation suite.



# Real-Time Digital Auto Gain/Sea Controls

NavNet TZtouch employs revolutionary real-time digital auto Gain/Sea controls to deliver a crystal clear radar presentation. With this new technology, NavNet TZtouch computes and applies an adaptive omni-directional anti-clutter filter with variable intensity depending on bearing.




NavNet TZtouch's simultaneous scanning technology allows dual progressive scan to display and update two radar pictures, both long and short range, at the same time as opposed to alternate update methods of typical conventional dual range radar. Autonomous control over gain and anti-clutter can be performed on each radar presentation. This can be used to have one screen with the gain set to locate birds and buoys, while you use the other radar screen to navigate.

# Radar-Chart Overlay

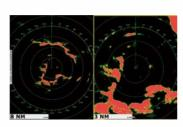
A Radar image can be overlaid onto the chart screen. Not only is this possible with the conventional 2D chart format, but it can also be projected onto a 3D chart presentation. Radar range scales in the radar chart overlay entirely depend on the range scales in the chart presentation, allowing you to view the radar image on the chart information at any magnification level you desire. (An appropriate heading sensor is required.)





Auto Gain/Sea Controls On

Auto Gain/Sea







### FURUNO Digital Filter (FDF™) Fish Finder

Sensor Lineup				
Selisor Ellieup	DFF1-UHD	DFF1	BBDS1	DFF3
Frequency	Dual frequency 50±20 and 200±25 kHz	Dual frequency 50 kHz and 200 kHz		The synthesized transducer works with dual frequencies between 28 and 200 kHz
Range Scale		8 basic range scales customized upto 1,200 m		8 basic range scales customized upto 1,500 m
ACCU-FISH™		Avail		
<b>Bottom Discrimination</b>	Available	N/A	Available	N/A
Power Supply		12-24 VDC		•
Transducers	1 kW	600 W/1 kW		1, 2 or 3 kW
				•

FURUNO Digital Filter (FDF™) fish finders feature advanced filtering capabilities and digital auto tuning, which eliminates noise, while delivering the ability to spot individual fish with clarity, accuracy and detail. Whether it is used for shallow or deep water, FDF™ fish finders give you what you would expect from a fish finder at all times.

# Find More Fish With TruEcho CHIRP™ Fish FInder — DFF1-UHD


An advanced technology for professional or enthusiastic fisherman. Designed to operate over a broadband range of frequencies utilizing a broadband transducer, the TruEcho CHIRP™ fish finder DFF1-UHD delivers significant advancements in signal clarity and target definition. The clear presentation of the sounder marks individual game fish and bait fish, even when tightly schooled together.

#### **Broadband Transducers**

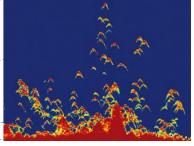








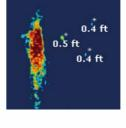




#### ACCU-FISHTM (Fish Size Analyzer)

FURUNO's award winning network fish finders offer a unique fish size analyzer function, ACCU-FISH $^{\text{TM}}$ .

The ACCU-FISH™ algorithm analyzes echo returns to compute individual fish size and display it on the screen.





In some instances, fish size indicated on the NavNet TZtouch may differ from its actual size. Please carefully ead the operator's manual prior to utilizing this feature.

ACCU-FISH™ is capable of detecting individual fish at a depth of 2 m down to 100 m and computing the fish size of those ranging from 10 cm to 199 cm.


# **Bottom Discrimination Display**

— BBDS1/DFF1-UHD

Utilizing input from the Network Fish Finders BBDS1 or DFF1-UHD, the bottom discrimination display will be shown in the following four categories; "Rocks", "Gravel", "Sand" and "Mud", either in dedicated graphics or colors with corresponding probability. This information

is helpful in spotting rich fishing grounds where you can boost your catch of the day.





13

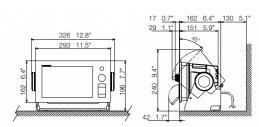
# Specifications

Model TZT9

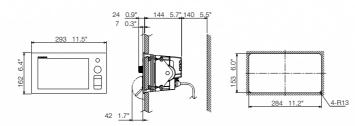


Multi Function Display	TZT9		
DISPLAY UNIT			
Type	Color TFT multi touch LCD		
Screen Size	9" wide		
Screen Resolution	WVGA 800 x 480		
Screen Brightness	900 cd/m <sup>2</sup> (typical)		
Language	English (US & UK), French, Spanish, German, Italian, Portuguese, Swedish, Danish, Norwegian, Finnish, Greek, Russian*, Chinese, Japanese  *Available in future update.		
CHART PLOTTER			
Cartography	MapMedia mm3d chart (Jeppesen/Navionics/NOAA)		
Memory Capacity	30,000 user points		
Alarms	Anchor Watch, XTE, Proximity, Depth, Temperature, Speed, etc.		
RADAR			
Display Modes	Head-up, North-up* *Heading input required.		
Echo Trail	Interval: 15 s, 30 s, 1 min, 3 mins, 6 mins, 15 mins, 30 mins and continuous		
Target Tracking	30 Targets* *Heading input required.		
INTERFACE			
CAN bus	1 Port		
LAN	1 Port (100 BASE-TX)		
USB	1 Port (USB2.0)		
Video Output	1 Port (DVI-D)		
Video Input	2 Ports (NTSC/PAL)		
SD Card Slot	2 Slots (SDXC card - supports upto 128GB)		
ENVIRONMENT			
Temperature (IEC60945)	-15°C to + 55°C		
Waterproofing	IP56		
POWER			
Power Supply	12-24 VDC		
Power Consumption	42 W (3.5 A - 1.8 A)		

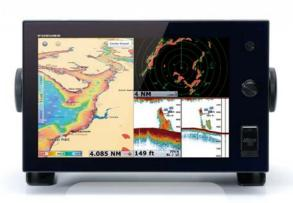
Multi Function Display (Table-top Mount) TZT9 4.7 kg 10.4 lb



 $\begin{array}{ll} \textbf{Multi Function Display (Flush Mount) TZT9} \\ 4.5 \ \text{kg} & 9.9 \ \text{lb} \end{array}$ 

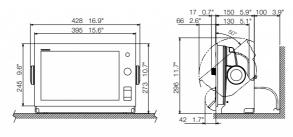


Model TZT14

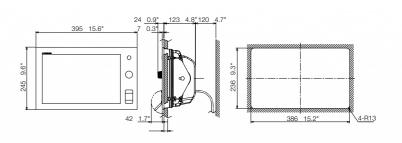


Multi Function Display	TZT14
DISPLAY UNIT	
Type	Color TFT multi touch LCD
Screen Size	14.1" wide
Screen Resolution	WXGA 1280 x 800
Screen Brightness	900 cd/m² (typical)
Language	English (US & UK), French, Spanish, German, Italian, Portuguese, Swedish, Danish, Norwegian, Finnish, Greek, Russian*, Chinese, Japanese *Available in future update.
CHART PLOTTER	
Cartography	MapMedia mm3d chart (Jeppesen/Navionics/NOAA)
Memory Capacity	30,000 user points 30,000 points for ship's tracks 200 planned routes (500 points per route)
Alarms	Anchor Watch, XTE, Proximity, Depth, Temperature, Speed, etc.
RADAR	
Display Modes	Head-up, North-up* *Heading input required.
Echo Trail	Interval: 15 s, 30 s, 1 min, 3 mins, 6 mins, 15 mins, 30 mins and continuous
Target Tracking	30 Targets* *Heading input required.
INTERFACE	
CAN bus	1 Port
LAN	3 Ports (100 BASE-TX)
USB	1 Port (USB2.0)
Video Output	1 Port (DVI-D)
Video Input	2 Ports (NTSC/PAL)
SD Card Slot	2 Slots (SDXC card - supports upto 128GB)
ENVIRONMENT	
Temperature (IEC60945)	-15°C to + 55°C
Waterproofing	IP56
POWER	
Power Supply	12-24 VDC
Power Consumption	60 W (5.0 A - 2.5 A)

Multi Function Display (Table-top Mount) TZT14 8.0 kg 17.6 lb



Multi Function Display (Flush Mount) TZT14 7.1 kg 15.6 lb



 ${f 5}$ 

# Specifications

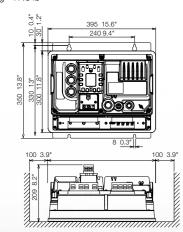
# Model TZTBB



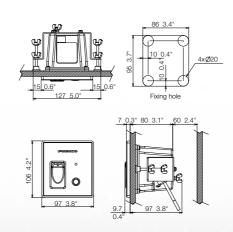


Multi Function Display Black Box	TZTBB		
DISPLAY UNIT			
Type	Custom multi touch monitor of your choice		
Screen Size	_		
Screen Resolution	Supports both wide and non-wide resolutions: 1280 x 720 (16:9), 1280 x 800 (16:10), 1280 x 960 (4:3), 1280 x 1024 (5:4)		
Screen Brightness	_		
Language	English (US & UK), French, Spanish, German, Italian, Portuguese, Swedish, Danish, Norwegian, Finnish, Greek, Russian*, Chinese, Japanese *Available in future update.		
CHART PLOTTER			
Cartography	MapMedia mm3d chart (Jeppesen/Navionics/NOAA)		
Memory Capacity  30,000 user points 30,000 points for ship's tracks 200 planned routes (500 points per route)			
Alarms	Anchor Watch, XTE, Proximity, Depth, Temperature, Speed, etc.		
RADAR			
Display Modes	Head-up, North-up* *Heading input required.		
Echo Trail	Interval: 15 s, 30 s, 1 min, 3 mins, 6 mins, 15 mins, 30 mins and continuous		
Target Tracking	30 Targets* *Heading input required.		
INTERFACE			
CAN bus	1 Port		
LAN	3 Ports (100 BASE-TX)		
USB	6 Ports (USB2.0)		
Video Output	2 Ports (DVI-D)		
Video Input	2 Ports (NTSC/PAL)		
SD Card Slot	2 Slots (SDXC card - supports upto 128GB)		
ENVIRONMENT			
Temperature (IEC60945)	-15°C to + 55°C		
Waterproofing	Processor unit: IP22 Switch box: IP56 (front panel)		
POWER			
Power Supply	12-24 VDC		
Power Consumption	43.2 W (3.6 A - 1.8 A - including switch box)		

Multi Function Display Black Box TZTBB MPU-002 8 kg 17.6 lb



Switch Box PSD-002



# WWW. NAVNET. COM





Whenever you require any information about NavNet TZtouch, just visit our web site (www.navnet.com), solely dedicated to current and prospective users of NavNet TZtouch.

At NavNet.com, you can access in-depth product information from various angles, including a NavNet TZtouch demonstration video, introduction to the product, product specifications, training videos, user interviews, and much more!





# Product Awards

Since the product's debut in February 2012, many accolades have been awarded to NavNet TZtouch all over the world, in recognition of its design excellence. Here is a list of the awards that NavNet TZtouch has won.

# Special Mention of the DAME award — Design Award METS Competition

Category: Marine electronics & Marine related software November 2012, the Netherlands

## "Product of the Year" by British Marine Electronics Association (BMEA)

October 2012, The UK

Chuck Husick Technology Award by Ocean Navigator magazine October 2012, The US

# National Marine Electronics Association (NMEA) award

Category: The "Best Navigation" and the "Best Radar" October 2012, The US

# The "Connex Most Innovative International Product" award

June 2012, The New Zealand

